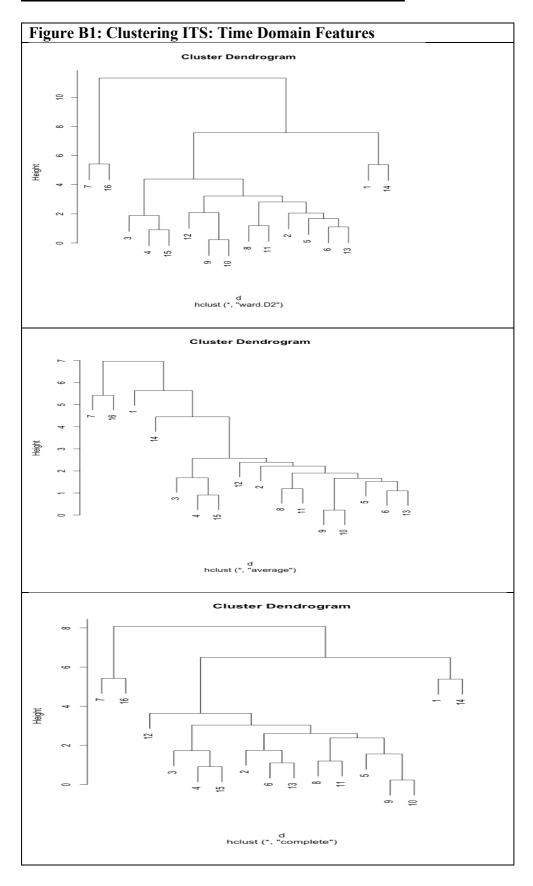
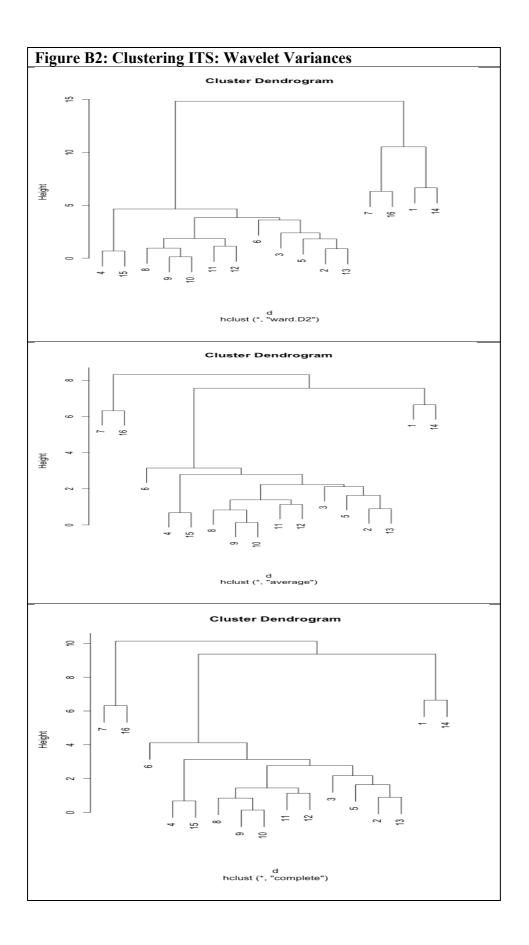
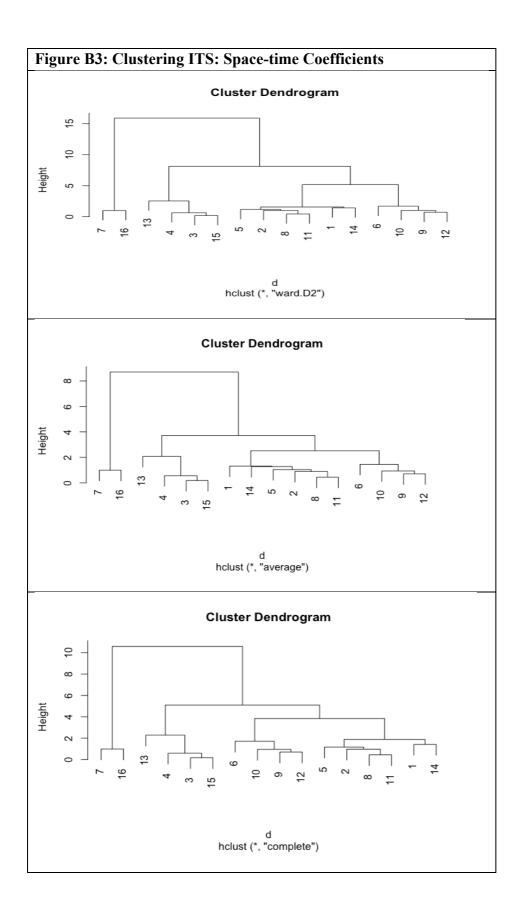
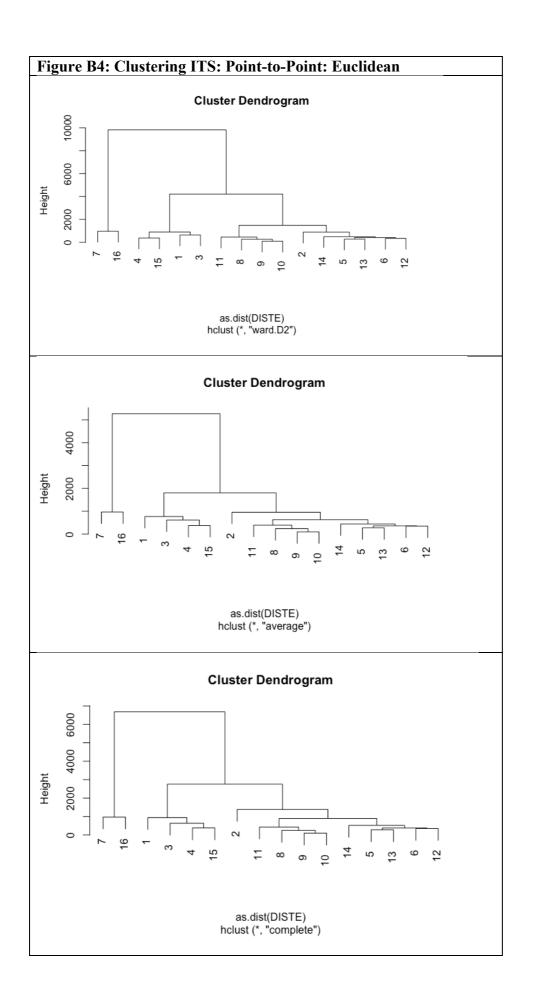
Supplementary Material B: Additional Dendrograms

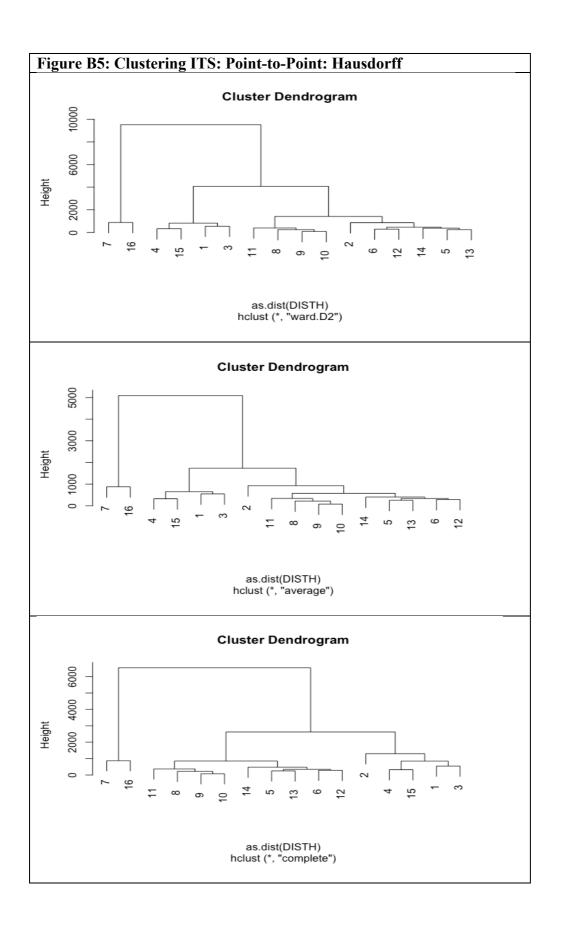
Sea Level ITS Hierarchical Clustering Solutions

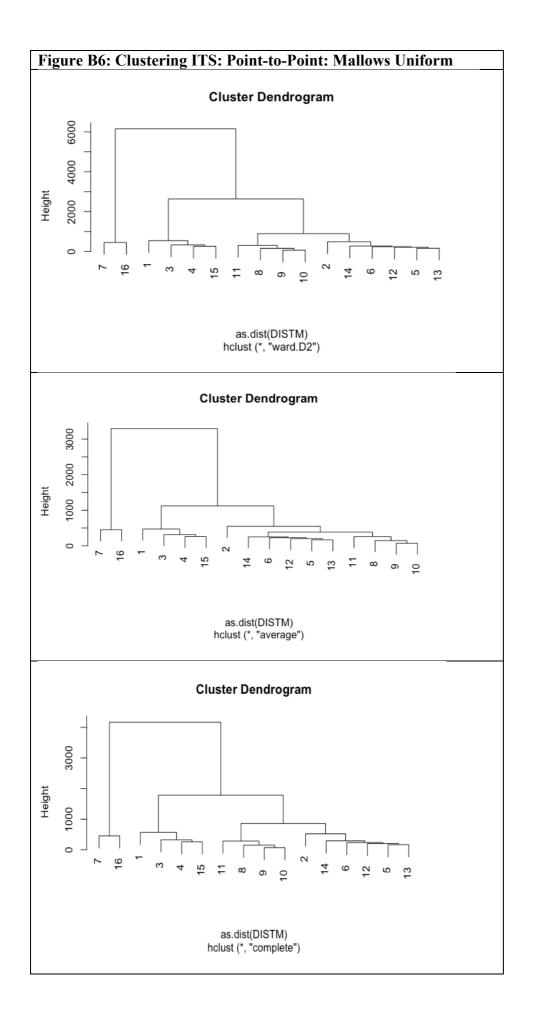


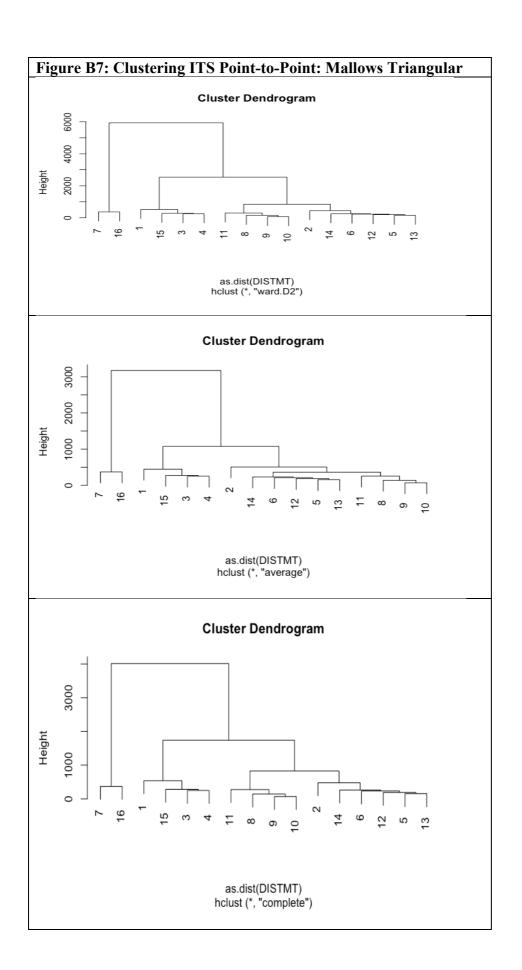


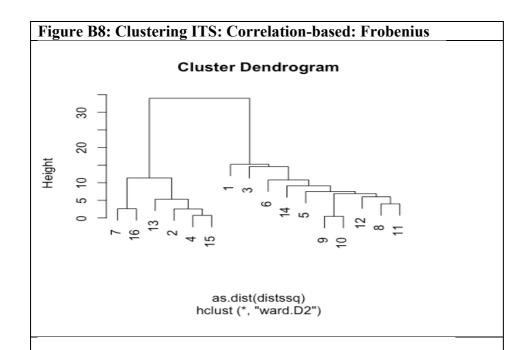




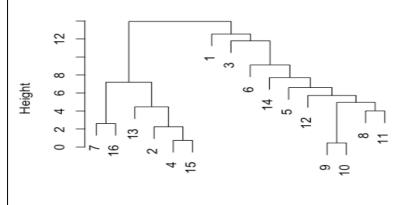













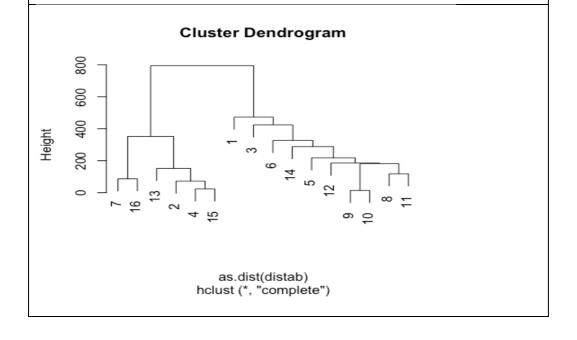


as.dist(distssq) hclust (*, "average")

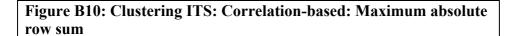


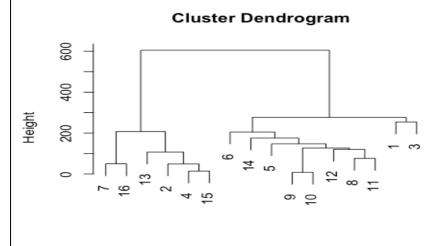






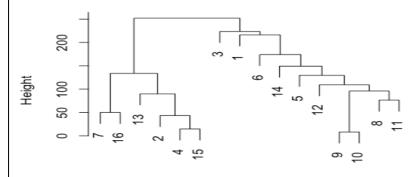
as.dist(distab) hclust (*, "average")





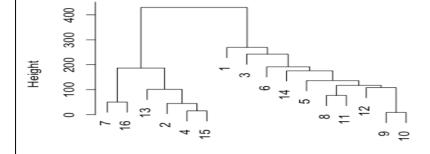
as.dist(distmrow) hclust (*, "ward.D2")

Cluster Dendrogram

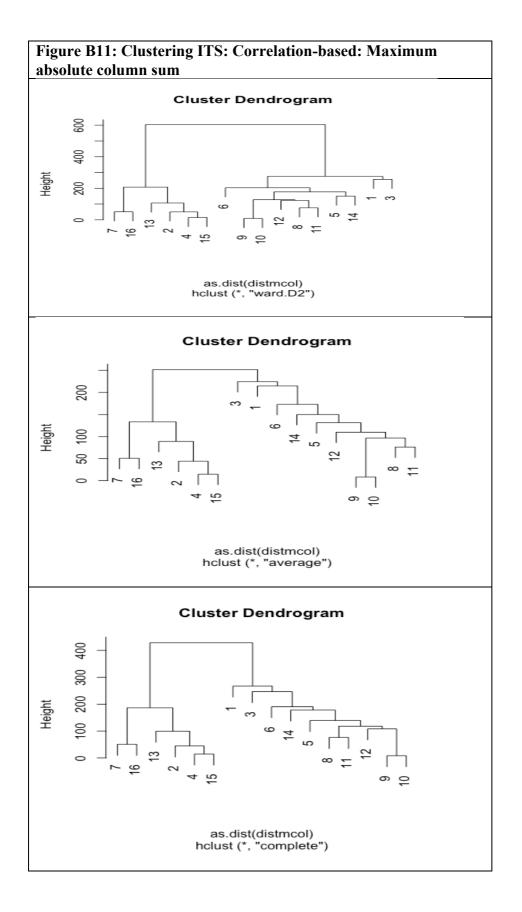


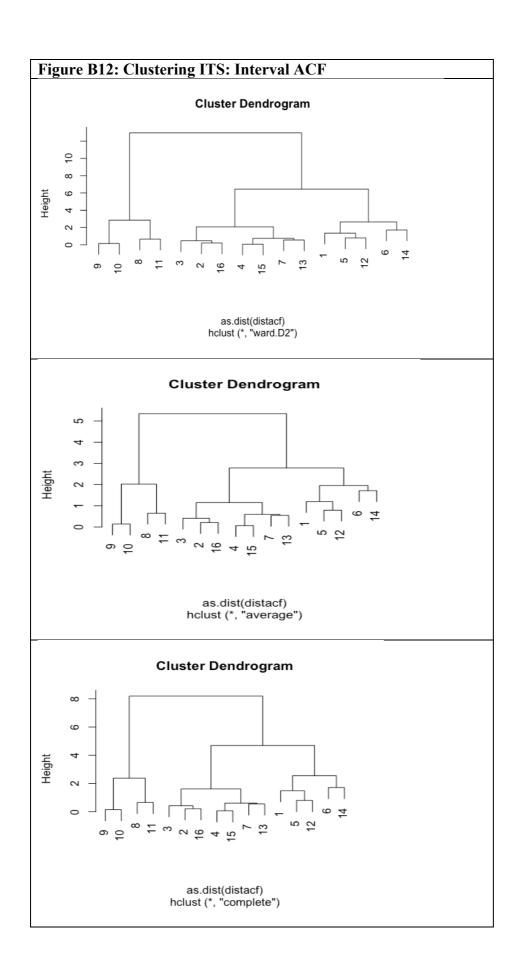
as.dist(distmrow) hclust (*, "average")

Cluster Dendrogram



as.dist(distmrow) hclust (*, "complete")





Daily Mean Sea Levels: Hierarchical Clustering Solutions

